Pearson Edexcel Level 3 GCE

Geography

Advanced Paper 1

Sample assessment material for first teaching September 2016

Resource Booklet

Paper Reference

9GE0/01

Do not return this Resource Booklet with the question paper.

Turn over ▶

S49794A
©2016 Pearson Education Ltd.



PEARSON

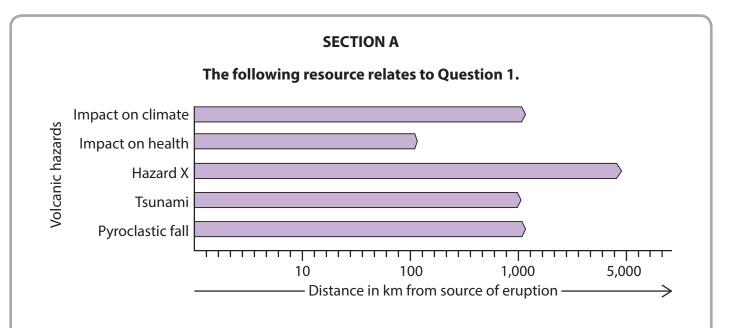
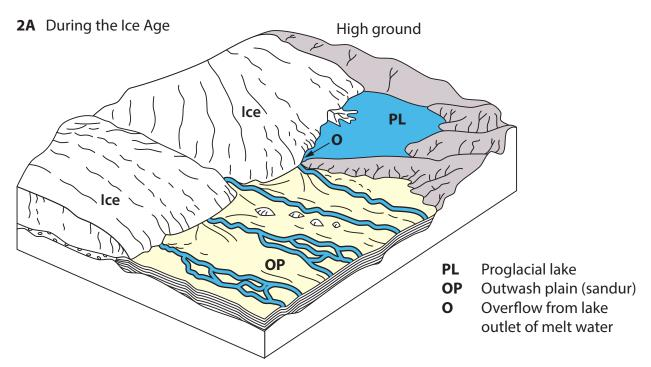


Figure 1

A graph showing the areal extent of selected volcanic hazards

SECTION B The following resource relates to Question 2.



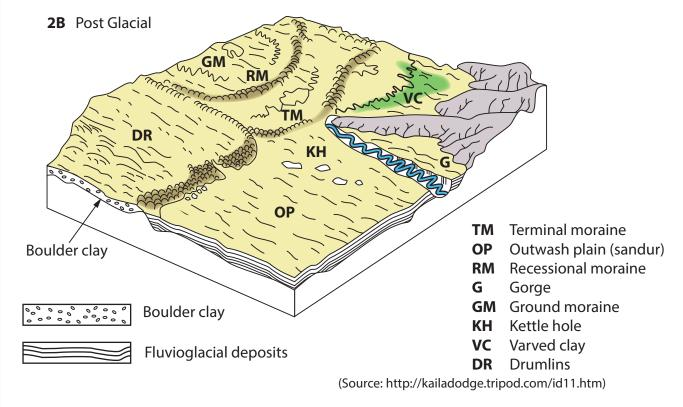


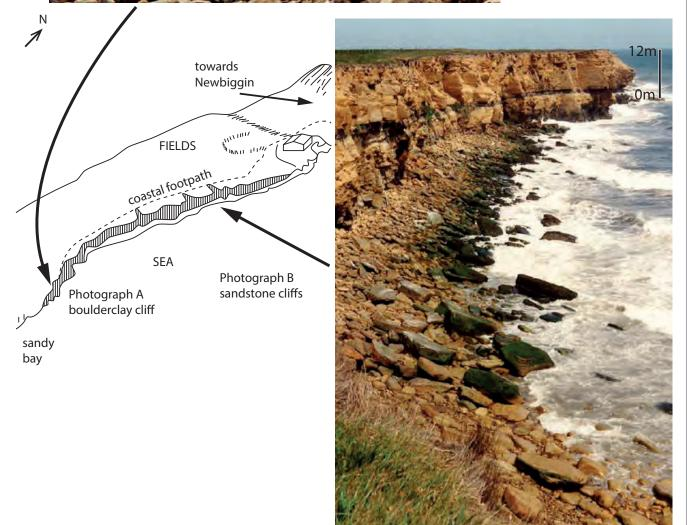
Figure 2

Two diagrams of a glaciated lowland during and after the Ice Age

The following resource relates to Question 3.



Photograph 3A



Photograph 3B (Source: Photos – Sue Warn)

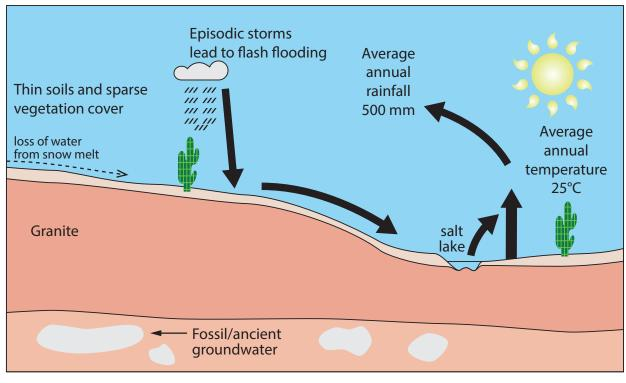
Figure 3

Two photos and a diagram showing contrasting coastal features in the north of England

SECTION C

The following resource relates to Question 4.

Area A



Flows of water (width shows relative importance)

Figure 4A

Diagram showing the water cycles

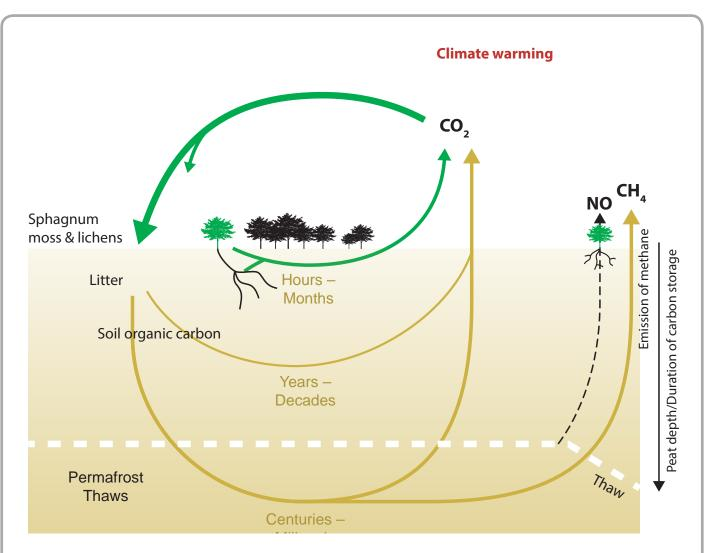


Figure 4B

Diagram showing how climate warming impacts on he carbon cycle in a tundra environment

Every effort has been made to contact copyright holders to obtain their permission for the use of copyright material. Pearson Education Ltd. will, if notified, be happy to rectify any errors or omissions and include any such rectifications in future editions.